JCA

Trip No 24

USA: California / Oregon / Nevada

JCA12700 - 13290

20th May - 12th July 1992

20 MAY, 1992 : CALIFORNIA

Etythonium multicopoiderm
Calochortus coerclaus?
Dichelostemma
Triteleia
Castilleja

21 MAY 1992 : CALIFORNIA

12703 706 707	, Minulus bifidus	(Butte Co., SW of Eulge Bridge (on N Storte Leather R.	4-30m. (1400') "	Steep, open slopes belour
708 * 709 * 710 * 710	 Stythonium multiscopoideum (cliftoniu) Calochortus ? coaraleus Stris tenuissima var. purdyiformis) { Butte Co., Bulga Rd. on N } [Forte of cleather River }	420m. [1370') ["	Steep, stony serpentine sloped
713 713 714 717 717 71	3 Aristolochia californica	{ Plumas Co., Notork steather? River, SE of Stornie { Plumas Co., Notork steather R. Ut Belden { Plumas Co., Keddie, Nof Jumey (Butterfly Oreale)	500 m. 710 m. (2355') 950 m. (Stor')	Wet areas : streamsides & gu Su moss on vertical, shade Among boulders along and i
	Jris hartwegie var. pinetorum Delphinium nudicaule	Plumas Co., Greenville,	1090 m. (3570') " " [1070 m.]. (3500')	Othin humus loyer over clay in ce

{Butte Co., Magalia, NE of } 760 m. (Among apressus sargentie on story, serpenting) In fruit S Oroville " (slopes Liloc 0 Violat blue 0 Scalet. 0

Pinte P Pole orange. 0 P sonifers Uranye; Im. O of screen ~ } In fruit 5 by scruber J ... 5 : seed immeture; very feur plants: 0 Infruit : unmature ulleys. White/yellow P Led cliffs Whiteh O in stream In fruit S

conferous woodland. In fruit S Jellow 0 Pala yellour O Scarlet O t Pale yellow. P

2	YAM S	1992 : CALIFORNIA		· · · · · · · · · · · · · · · · · · ·	
		Paeonia brownie Fritellaria pudria Colorhortus leiebtlinie	[ESE of Beckwourth]	1520 m.	(Ill summer-domant species in depurprete condition : e seed set and in prematu
1	2724 725	Zzythronum purpurascens	Elumoro Co., above Round Velley Reservoir, 5 of Greenville	1370m. (4-500')	Grovelly slopes among spo
	726 727 728	Viola beckwithic Delphinium nutallinum	Sierra Co., Nof Sattley Sierra Co., SE of Sierraville	1520 m. 1870 m.	Story banks & in sondy soil Gravelly areas among arts
2:	3 MAY,	1992 : CALIFORNIA			
	2729 730 731	Chlox pedvinater? Calyptoidum umbellatum	{ Mono Co., Virginia Lokes Rd. ? W of Conway Summit	2850 m.	. Upen areas with artemisis & amo
*	782 783 734 735	Calochostus excavatus	Ingo Go, Gerkin, Sof Bishop	1350 m.	Among Rosa, Salix scrab in cho
*	736 737	Calochortus Kennedyi Delphinim provide	[Anyo G., Deep Springs Valley,] [SW of Gilbert Summit	1620 m.	Open stony slope with spane
	738 739 740 741 741	Argemone minita sep. argentea Chlox Cotantina Errogonim ovolifolium	(Inyo b., White Mts., SSW) of Westgard Pass	2,200 m.	Gravelly roadside areas. Among Asternisia in openings Story slope among spans du
	742 743 744 745	lattagalus coccineus	{ Anyo G., Nhite Mts., Stoll] House Springs		Steep, loose slopes.
	745		۰ (۲		

n this area in a very lither no flowers or no ite dotmancy.

esse conifero. In early first 0 (aced immetere).

among Artemisia In fruit 5 Emisia S

ry aparse Pinio White & lelac : P Pinh. 0

ay (now dry) Infinit. S = front

Artemisia, etc. Ar faint 5 (mattere S

among duaperus link to white 0 mignerus link : white lus. 0...

In immative frict

12 7 4 6 747	Anemopsio californica	Anyo Gr., SW of Jone Rine	1130 m. (37001)	Wet, alkaline seeps among
74-8 74-9	Eschecholyia ? dépterpointe	(Inyo Co., SSW of Keeler to Panamint Springs (above Rainbow	1200 m.	Upen slopes in grovel : Yucca b.
750 751 752 753	Calochortus kennedyi var. muniji Sahria domii sap. gilmannii Chlore ? atanamin	Lanyon.	2130m. (± 70001)	Upen areas among artenisis in gra Upenings sumong junipers with 0
754 755 756	Renotemon fruticiformis	((Narosci scins)	47 5 54 16	Grovelly ridges and along washe
	1992 : CALIFORNIA	Jos Angeles Gr., N of funcaster (at Avenue E and 14)	760 m. (25001)	Open level sites among desert a
*12757 758 759	Calochartus striatus Et remmtodendron californicum Renotemon centranthifoluis	(at Wenue E and 14) Kem Co., W. of Frazier Parke	(25001) 1430m. (47001)	· · · · · · · · · · · · · · · · · · ·
760 761 762 763	Calochortus splendens Calochortus kennedyi	Ventura Co., Lockwood Valley MM.	1540 m.	Open meadows & among spa
764 765 766	Calochortus Kennedyi	"[Wagon Road Canyon] (10.8 miles E of Ulezena junction)	(450n.	Stony areas in openings amo
767 768 769		Lockwood Valley Rd., 4.4 to junction; numerous of Sulphur Spings Ed Santa Barbara Co., Uzena		Openings among Attenisia
	8 Dicentra chysantha {	Ranger Station on 33 S of Lockwood Valley Rd junction Santa Barbara Co., Cuyama R. valley E of Santa Maria	1 	Upen situations on level sites Steep, open story ohope

White 0 grosseo Lemon yellow S: fear yone Jellour : occasional oranges higher up PS welly soil Itemisis Violet-blue 085 White to day pink OBS en' (dry). Pale pink 085 scrub (alkaline) Silac; dorker reins PS Jellow Searlet 085 arse Artemicia] In bud OBS OBS OBS frue ng scrubt. Scarlet in sandy clay. Likac 0BS among scrub. Not yet in flower

In early finit S.

26	MAY,	1992	:	CALIF	DRNIA
----	------	------	---	-------	-------

San Luis Obsapor Co., White to liloc PS Early fruit 170 m. In heavy clay among grasses on open slope. 150 m. Steep, story slopes above stream in canyon. Reserving Conyon, E of G Son Luis Obiopor Calochortio simulano 12770 * 771 Salvia spathacea Scarlet P Kechiella cordifolia 772 Struit immature 085 773 Paronia colifornica Pale crange P 774 Nimulus P Bud 775 Calochortus obispoensis Crevices & ledges on losse, serpentine cliffs Yellow 776 Bloomerra crocea vot. aurea Paleyellour 025. York Mt. Rd., W of Lempleton . 778 400 m. Steep story banks in deciduous woodband. Calochortus albus var. fubellus Pale crimion P Early fruit 27 MAY, 1992 : CALIFORNIA (Julare Cor., NE of Springville : Camp Wishon Road [N Fork of Middle Fork Stule River] Open, tocky hellsides ; among scrub 12778 Jucca wheeplei 1150 m. White P 779 Minutus Butter-yellow HP Dendromecon Hyrdum 780 O Sminature Yellow Dichelostemma volubile 781 Enk 782 783 Dudleya 784 1250 m. Un shaded cliff ledges in deciduous woods. Yellow In fruit * 785 Calochortus amoenus S [Aulare Co., above Coffee Camp,] [E of Springville (Meddle Forte) Jule River) 786 850 m. Aris munzie 787 Among boulders on sides of scrub-filled gulley ₩ 520m. S Ariteleia loxa 788 * [Aulare Co., Mineral King Road, * 789 750 m. Steep slopes and ledges on rocky outerops " Among scrub, usually on sides of gulleys Calochortus amaenus In fruit S NE of Three Rivers (3.5 miles from (E Fork Koweah River) Junction) 790 Aris munju 29 MAY, 1992 : CALIFORNIA (Napa Co., Snell Coayon (off Butto Conyon) along Smell Creek. ESE of Middletown Upen grossland in valley bottom 330 m. vernally moust areas. Ariteleis peduncularis Lupinus Calochortus vestre 12791 White / in fruit S 792 dovender 0 793 Willite (Napa W., (128) Sage Conyon Rd.,] S of Sake Hennessey 794 Upen grassy slopes with spane scrub 100 m. Calochortus luteus 795 Yellow

30 MAY,	1992 : CALIFORNIA			۲
12796 797	Calochortus luteus	[Alameda G., Redwood Ragional Parte : off Soaquin Miller Rd.	150 m.	Gracey clopes in openings a
798	Minulus	••••••••••••••••••••••••••••••••••••••	••	••
<u>31 MAY,</u>	1992 : CALIFORNIA			
12799 800	Calorhortus superbus	(2l Dotado Cr., Shoo Ely Rd. Nof Placewille (along Leumann Redge S of Spanish Flat)	720 m.	Openings among Punies in
801 802	Calochortus venustus	{ El Dorado (r., Grundy Shut } ESE of Somerset }	700 - 800 m.	Slopes & steep tranks with
803 80 1	Calochortus venustus	(2l Dorado Co., junction of Sweeney Rd. & Gringly Alat Rd. (SE of Clacerville).	950 m.	(lpen slopes with occasional
1 JUNE,	1998 : CALIFORNIA	Vaca Mts. {Solano Co. / Mix Canyon } NW of Vacaville }		
*12805	Calochortus amabilis	NW of Vacaville J	c. 350 m.	Steep scrub-covered slope
* 806	Aritillaria affinis	· · · · · · · · · · · · · · · · · · ·	<i>\$</i> 2	
* 807	Aris femaldie	84	<i>n</i>	51
* 808	Lepechima calycina	**	יי 1 א מי	
* 809	Advantum jordanie Ritzergramma triangularia	**	c 300 m.	Shaded rocks & steep banks
* 810 811	Ketzvogramma treangulaus	tı	••	
* 812	Calachartus amabilis?	(Jake Co., Butto Conyon Road,	3 50 m.	Among Arctostephylos on story
* 813	Aritellaria ? recurra cocarea	(Lake Co., Butto Conyon Road, SE of Middletown	34	0 1
★ 814	Erythronum helenae	₩ ₽#		4 <i>8</i>
815	0			
* 816 817	Dedecotheon hendersonii?	SLake Co., Walker Rudge E of Indian Valley (NE of Clearlake)	500 m.	Steep, open grassy slopes
819		(NE of Clearlake)		
820				
821				· · · · ·
822				

mong Rinus Yellow P Otange. P

part shade Lilico, purples P Pinies, etc. Pinks, puples P l'pines. Pinkis, puples. P

o In fruit s in woodland ... S s s

y, serpentine slopes In fruit S. She fruit S: fue D' "S; fue "S

2	JUNE,	1992 : CALIFORNIA		
12	823 824	Scoliopus bizelovii	Mendocino G., Mountain View Rd W of Booneville	150m. Minist, shaded bask under 1
*		Stris purdyi hybrids	(ofter Faulkner Pk.)	200 m. Upen & part. shaded slopes an
		Scoliopus bigeloiri	" (2.4 miles from junction	" { Moist areas in mixed conifer
3	JUNE	1992 : CALIFORNIA	Humbell+ C- DIF J G. Housella	
	830 831	Colochortus vestae	Humboldt Co., ENE of Garberville on Alderpoint Road.	600 m. Upen grossy slopes along ridge
	832	Hackelia californica	Schinity Co., Sassies Lookout Rd. ?	1630 m. Story openings in conferous
	833	Hackelia californica Erythronum californicum	[Stimity Co., Sassies Sookout Rd.] above Zenia	" "
	834	strillatra recursa	1 I)	11
	835 836	Calschortus caendeus fimbriatus	4	. 90 \$F
	837	Store toniussimo		
	838	Aris tenussima Calochortus caeruleus fimbriatus	••	1660m. **
4	JUNE, 1	992 : CALIFORNIA	(ALLE C CLE)	
*12	840	Stritellaria jecurva	Schinity Co., Canyon Creeke Road) N of Junction City	ICAD CL
*		Doderatheon	(it of sumation (ung)	1640 m. Steep, stony serpentine slopes
	842	Sigtherrow colifornicum	ананананананананананананананананананан	*/ · · · · · · · · · · · · · · · · · · ·
* 8		Stythonium californicum Lewisia cotyledon heckneri	••• •••	" Assures on vertical, shaded,
* *		Calochottus caeruleus	Armity Co., NE of Weaverville (above E Weaver Creek).	750m. Story slopes in coniferous f

redwoods. Seed dehaced. mony competes In fruit. S redwood. Seed definited. L e; in chay. White P White OB. In fruit S None seen 1992/D Leloc. OB woodland Clean P Liloc OB with spane scrab In fruit : feur S serpentine cliffs " S forest. Libic: 5 no aprivilus; light green glassy lf.

4 JUNE	, 1992 : CALIFORNIA			
	· · · · · · · · · · · · · · · · · · ·	(Frinity Co., Finity River valley, S) fof Bear Creek trailhead		
*12849	Fritillaria recurva	2 of Bear Creek trailhead)	960m.	Story slopes & openings in c
* 850	Esythronum californicum ?/ citim	um vat. todetickie	••	
851		88	51	14
* 852	Stritellaria purdyi	**	**	Upen story slope
853	• `J	ž ran		• 0 •
854	e Sala de gante en la companya de la c	[Atimity / Sisteryou Co. line,]		
855	Viola lobata pychodes	? Scott Mto. at summit of Hwy 3. (Canville to Callahan).	1650m.	Story openings in coniferous
856	Viola lobata pychodes Stris teniussima	(Camrille to Callahan).	6+	
857	Colochortus coeraleus fumbricatus ?	4	**	£*
858				
859				
860	Rhododendron occidentale	(Hinity Co., along Hury 3, above Scott) (Mt. Creck.	c. 1400 m.	Open slopes with moisture seep
861	- -			
* 862	Erythronium citrinum rodericki	Johnity G., above Scott Mt. Creek] (N of junction with Slangle Blue Creek)	c. 1200m.	Shaded slopes in conferon
86.3		(N of junction with Langle Blue Creek)		(Iype locality).
5 JUNE,	1992 : CALIFORNIA			,
12864		(Siskiyon Co., NW of Cecilville) (S Hotk Salmon River) near Grant (Creek Mine		
	Arillum chloropetalum Holocherus discolor	(S Hothe Salmon Kiver) near Grant	600 m.	Mout steep sided gulley m
865	Holocuscus duscilat	(Neek Illine)	14	Moust steep sided gulley in a Wet area at edge of woodle
866	d'+ 10 +0.	CHARLE MALE A MAR +		
* 867	Stris tenex telamathensis Dichelostemma ida maia	(Humboldt Co., NNE of Orleans to Someo Bar (Klamath River Valley)	180 m.	Upen stony slope at margin
868	flichelistemma tota · mata	(Someo Bar (Manath River Valley)	14	47
86 <u>9</u>				·
870	NALLER A ALAD	HILL SIL DI CONT	1500	C+ ·
871	allum folcifolum	Humboldt Co., Striday Ridge, SSW off. Willow Creek (off Berry Summit)	158UM.	Story areas in openings amo
872	Penstemon Aris termonica (Du Lui	off. musur (reek (off Derry Summe)	•	<i>}</i> ,
873 874	Stro tenusouna / pundyi	H A A A A A A A A A A A A A A A A A A A	• •	**
874	Calochortus coercleus	• • • • • • • • • • • • • • • • • • •	\$7 **	17
875	Pelin d'Une	"	**	•••
876	they diffusa	(1 Fa	••	l. 10 1 1
877	Artillaria glauca	r 4	*1	Joose takes on steep, open, h

In fruit 5 DI-S conferras forest Yellow P Cream O Juliac, white O forest rage. White . P. In fruit 5 us forest mixed woodland In fruit S land. White: fire forms. of woodland : among grass : in first S Seed immature OL ng confers. Red purple P Violet puple P Cream; violet venis : P Lilac 0 In print 5 Sectimmature 0 N-facing slope Seed unitation o

5	JUNE	, 1992	:	CAL	IFORNIA	

*			Humboldt Co., Striday Ridge SSW Of Willow Creak (off Berry Summit)		
	2878	tiola halli	? of Willow Creek (off Berry Summit)	1420 m.	In story turf of opening in con
	879	Dodecathern		• ∎€	
*	880	Lewisia nevadensis	tı T	**	*\$
	881	Aritillaria offinis	••	3 *	4 x
	882	* 4			
	883	Delphinium trollifolium	I Humboldt G., Sittow Hell Road	1070 м.	Among long grass in wet gulles
	884	Liluim	[Humboldt Cr., Stillow Hell Road SW of Willow Creak (off Berry Summit	(35001)	Among long grass in wet gulles
	885	Cotnus	2 VU U 2		*
	886	Cornus Aquilegia formosa	44	84	**
	887		12	**	
	888	Silene californica	t 0	44	Steep, dryich part-shaded be
		Y Y			
ŀ	JUNE	, 1992 : CALIFORNIA			
		· · · · ·	Humboldt Co., N of Brick.		
ť	2889	Inllum	14 V	± 100 m.	Deep shade of redwood forest in
*	890	Gullium Vancouveria hexandra	**	£ 1	
1	891	Saxifraga		141	•
	892			£.¢	· · · · · · · · · · · · · · · · · · ·
	893		{ Ial Norte Co., SSE of Crescant } City	te	
	894	Liluim columbianum	l city J	**	Openings & along roadside in red
	895		V		· 0 0
	896		ſ		
*	897	Anis ? immominata	[Del Norte Co., Gasquet Mountain] above Gasquet	390m.	Steep wooded slopes at margin
	888		Cabrove Gasquet J	Ja.	
*	899	Incluin rivele	14	\$ 4	
	900				··· · · · ·
*	901	Stillsim twale	{ [S of state line]	400-450m	. Among dense undergrowth under a
-	902	Rhododendron occidentale	((S of state line)	*9	
		Rhododendron	• •	••	N
		Ledum	:	19	. •••
	905	Aquilegia formosa	. 6 4	84	**
*	986	Aquilegia formosa Erythronium citrinum	**		**

In fruit s iferous forest S [Reflowers or fruit in 1992] Ayure-blue: few 08 Not yet in fl. 08 White 08 Scarlet 08 y. Scarlet OB anks Om fruit S White S White OB. n fumus layer Change P wood forest of dense undergrowth In fruit S coeffers on steep slopes. White Ρ Pink P White 0 Searlet 0

In fruit

S

6	JUNE, 1992 : OREGON					
1 2907 908 909 910	Calochortus howelli	{ Josephine Co., above W Stork } { Illinois River SW of Brien }	470m. (1550pt.)	Open story slopes with greaus rocks, among artemisia	Rot yet in	flower
911						
<u>7</u> J	UNE, 1992 : OREGON					
12912 913 914	Chlox adaugeno Linnaea borealis	Lappy Camp Road	500-900m.	. In deep shade in woodland to exposed talas slopes	Penie Nhite.	
* 915	Eightennin howelli	**	850m.	Upen, turfy, stony slopes with sparse confers	In fruit	S
* 916	Calochortus	h h	• • •		· V	S
* 917	Aris chrysophylla	₩ ₽	••	47	* •	S
* 918	Ulola curresta	₹ ₽	17	84	2 /	S
* 919	Phlox speciosa	U .	LT	17	**	S
920	Silene hooken	63 6	*	11	lo seed e	et.
* 921 922 923	Aris bractesta	[Josephine Co., Walds Hill (5] [of Waldo on Sanger Reak Road)]	650m.	" Upen story areas among scrub & woodland banks	. In fruit	S.
924 925 926	Calochortus tolmiei Calochortus howellii	{ Josephine Co., Eight Dollar Mt.,] SW of Selma (South slopes). }	450-500m "	. [Open slopes overlaid with volcanic detritus ~] - among sparse Arctostophylos	Seed dely White	rced S. P
927						
* 928	Erythronium citimum	[Josephine Co., Studdler Mt. Rd. 7	500m.	lennes among concless in string superties suit	An Luit	.0
930	Erythronium citinum Fritillaria	{ Josephine Co., Studdler Mt. Rd., } SW of Selma, above Josephine Creak)	5 **	Openings among confets in story, supertine poils " Winged fruits	. Seed ± gone	S fu
999.	Dicentra oregona	{ Josephine Co., Fuddler Mt. Rd., ? (SW of Selma, above Mikes Gulch)	820m.	Loose, N-facing, serpertine talus	White-pinh Rich red .	
933 934 935	Lihum bolanderi	• ~	N	\$•		

land to exposed talks alopes Penker P Nhite. 0 slopes with sparse confers In fruit S y scrub & woodland banks. In fruit S. d with volcanic detritus ~? Seed definced 5. pm. e Arctostophylos ! White . P - in story, serpertine poils In fruit S " Winged fruits: Seed & gone S fur: DI

expertine talus White-pink S Rich red. P

8 JUNE , 1992 : OREGON

	938 939 940	Erythronum?hendersonii Erythronum hendersonii Camassia	Jussephine Co., State Creek Rd. W of Wonder Jussephine Co., Applegate River ? Valley, SE of Murphy	450m. Steep slope in openings in mis 350m. Stony clay under deciduous "
		Erythronum INE, 1992 : OREGON		
		Erythronum hendersonie Stritillaria gentneri	Salackson Co., abacksonville (near old cemetery).	500 m. Among scrub in deciduous we
* *	948	Erythronium frendersonie Camassia Caluchortus? tolmiei	{ Jackson Co., Upper Jable Rock} N of Medford.	450m. Upen grassland & openings
*	949 950 951	Calyptridum umbellatum	{ Jackson Co., S of Howard } { Prairie Lake	1500 m. Growelly slope above south shore
*	933 954	Frillium Erythronium klamathense	Slackson Cr., S of Fish Lake ? (at NFD 024 off Hury 37) Klamath Cr., S of Fournile	1370 m. Conferous woodland. 1800 m. (Dry, shaded attuations in stor with pine-needles under Pin
	955 956	· · · ·	alake	(with pine - needles under Pin

· · ·

xed woodland. Infruit SL:BM.

n S n S.

oaks.

vodland (Querus). In fruit S None seen. -

among deciduous oaks In fruit 5 5 Seed dehisited.

of lake. Eink. S

Red - seed immatere

ny soil overlaid ? In fruit. S

11 JUNE, 1992 : OREGON/CALIFORN

1	2957	Calochortus parsistens
	958	Chlore
¥	959	Levisia cotyledon Brodiaża hendessnii
	960	Brochaica hendessonii
	961	
	96Z	Cheilanthes gracillima
	963	U
	964	Lilium waskingtonianum
	965	0
	966	

California, Siskyou G., Zeadwood clockout Rd., W
Joeka (High Ridge Rd., NNW
of Grunsight Leak) 1750m. Upen growelly sites and in losse serpentine detritus of Upen gravelly areas along serpentine ridge-top Stissures and ledges on serpentine outcrops on ridge Aissures on igneous cliffs.

12 JUNE, 1992 : OREGON

129	67	Eriogonum	Douglas Co., above Callahan Greek	460m.	Steep, open, story sepertine.
* 9	968	Erythronium oreganism leucandrum	S of Liller (E of Canyonville)	<i>i</i> ,	
5	969	Sisyrinchum		• •	
5	970	Brodiaea hendersonie	61	P #	u
* ?	971	Camassia	n.		· •
5	72	Friteleia	tt	"	h
. [973		વ	*7	N
*	974	Calochortus umpquaensis	11	ta	₹ 1
•	975	i V			

JUNE, 1992 : ORE

* 12976 Doughas Co., W of Mystle Creek (S off Boomer Hill Rd.) Calochostus somici telmisi 977 Erythronium oregonium leucardrum 978 Camassia 979 Dodecatheon Stris chrysophylla 980 Calochortus coxii 981 982 370 m. Among grasses on N-facing slope shaded by conifer

Embe Emile OBS Clinct S all diges Inpead " : few

Among scrub on steep N& W-facing slopes

White/puple P

2 slope.

In fruit, o S : few S : few Bhevrolet 0 Infinit S.

) Modoc Co., Warner Mts., E ? ? of Davis Creek (Elum Valley)) 12983 Sesymohum douglaci Dodecatheon conjugence * 984 Fritillaria atropurpurea ₩ 985 [norsign of 1992 growth: old seeds only. Burple pink OB. Calochostio macrocaspuo 986 allum acuminatum 987 In fruit 5 allum platycaule * 988 Astrogalus pushe var tinctus * 989 990 991 Mont S dahuman 1450 m. Gravely soil on open site above roadcut Fritellaria pudica Modoc Cor., S of Davis Creek * 992 993 994 995 15 JUNE, 1992 : CALIFORNIA Shoota Co., S of Shingletown (on Wilson Hill Rd.). Aris chartwegie tenussima 1000 m. Upenings in mixed woodland, mainly Querus. Gream. O 12996 997 Calochortus tolmiei * 998 Fritillaria eastwooduse 999 *13000 Canothus prostration 001 002 [Shasta Co., SW of Shingletown [(on Battle Creek Bottom Rd.). Infruit S Clematis basiantha Keckiella lemmonii 500 m. Among boulders in opening among scrub. ₩ 003 * 004 005 006 : 16.6.92. * 007 devisia contelouii In mors on vertical, shaded diffs. Elimas Co., N State Steather River at Belden 710 m. " S 008 S Butte Gr. ; Stable Mountain ; (Jable Mt.) N of Otoville. (Cherokee Rd.)? 150 m. Upen grassy slope in heavy soil. * 009 Colochartus superbus 41 S

13010	Erythronium helenae	Lake/Sonoma Co., Western Mine) Rd., S of Middletown (NW Alope of Mt. St. Helena)	700 m.	Steep serpentine slopes among Ar
011	Rediculario	7 Rd., S of Middletown (NW {		· · · · · · · · · · · · · · · · · · ·
* 012	Ceanothus thyseflorus occidentalis	Alope of Mt. St. Helena)	**	11
013	Strillaria recurva coccinea	11	4.	• •
* 014	Cupressus sargentie	•	./	18
* 015	Fritillaria pluriflota	{ Jake Co., Walker Ridge Rd. off } Hury 20	600 m.	Upen grassy areas in heavy
016	Calschortus luteus	Hury 20 YS	600 m.	Upen, grassy areas in heavy
* 617	Friteleia laxa		H	AP
018		1	11	
* 019	Eriophyllum lanatum	t.	R.	AL
020		10		
* 021	Calochottus aplendens			Among grasses & scrub on stee
022		U. C.	£.	00
023		· · · ·		
* 024	Salvia sonomensio	(Jake G., S of Mount Konorti)	550 m	Edge of Arctostaphyles scrub on a
025		((SE of Kelseyville on Hury 29) J	•	9 D
* 026	Calachertus luteus	Stake Co., Nof Clearlake	410m	Among graso on open stope
027	Calochortus luteus	l (on Hwy 53 between Polh St & Davis St.		
€ 028			:	
* 029	Fritillaria purdue	I daka Co. S of Jakeport	450 m	Serpentine talus on steep,
030	Artillaria purdyi Alluim uniflotum	Lake Co., S of Jakeport (off Hury 29/175).	ti interest	"
031		())		almo
632			:	
033				
034				
635				
036				
037				
038			· ·	
039				
V 07	· · · ·		· :	

retestaphylos scrub. In frint 5 S feur = WR S S S clay. 11 S 14 " S p E. fairing slope. " S. open slopes. In fruit S es. In frint S open slope du fruit]S/L:DH (white few punk) "]:S:fer" at all seed of these defraced.

18 JUNE	,1992	CALIF	OKNIA
---------	-------	-------	-------

*	3040	Arttillaria liliacea	Marin Co., NW of Nicasio	15m.	Low, grassy hills among Bacch
	041	Wyethia angustifolia	r y 11	••	8,
	042	Striteleia lassa nimea	14	u t	Among rocks on steep bank.
	043				0
	044				
	045	arabis blapharophylla	[Marin Co., SSW of Jonales]	15 m.	Etissures & ledges on W-face
	046	Romanzoffia Sitchensis	[Marin Co., SSW of Stomales] above Homales Bay	t y	U ¥
	047	Friteleia laxa rimea	"	F1	1 4
	048	Pityrogramma triangulasis	12	£1.	t •
	049	0 0 0	(Sonoma Co., S of denner above)	•	
*	050	Allum dichlamydeum	[Sonoma Co., S of Jenner above] Shell Beach	20m.	Ledges on coastal cliffs
	051	Smilacina racemosa		# 1	In dense scrub along gulley
	052	Ohis douglasiana	[Soroma Gr., Strish Hill (Coleman Valley Rol.) above Salmon Creek.	150m.	Ledges on coastal cliffs In dense scrub along gulley Grassy Slopes with coastal
<u>19</u>	9 June	E, 1992 : CALIFORNIA	(Vouley Mr.) where Salman men.		• •
413	3053	Calochortus albus	(Juolumne Co., Atalian Bar Rd., 7 NE of Columbia (S Fork Stanialaus R)	750 m.	Steep scrub-covered slopes in d
	054	Fritillaria affinis ?/microntha	NE of Columbia (S Fork Stanialous R)	e t	le I
	055	Erythronium tuolumnense	1 () ()	61	19
1	056	Aris hartwegu columbiana		650m.	Steep, open, stony slopes.
	057	- Q	12	••	
	058	Calochertris venustus	• •	1.6	• • • • • • • • • • • • • • • • • • •
1	059		, G., Redlill Rd., W of Chinese Camp :	360m.	Among spasse scrub on open
· · · ·	060		himse Co., SW of. Chinese Camp,	3,80 m.	
1	061	Triteleis hysicinthins	Redhill Rd., W of Chinese Camp.	360 m.	t.
	062	AL +00 ID		1000 m.	Upen grassy slopes among this
	063	Calachortus - superbus / veruetus	[Mariposa Co	\$ 1	
	064 065	20 JUNE, 1992 : CALIFORNIA		•	
	066	Dandenman marduin	(Julase Co. NF of Springville, 7	150m	Steep, rocky slopes, among
	067	Dendromecon rigidum Dichelosterma volubile	(Julare Co., NE of Springville ? . Camp Wishon Rol. (N Fork of Middle Fork Jale River)	1) 1)	
	068		(N Faste of Middle Fast Jale River)	••	13
-		Memulus longiflorus	(avoi a of a more court court of	\$ 4	t.
不	069	Jucca whipplei			

aris scrub In fruit S S: feur : WR ing coastal cliffs In fruit S Seed dehaced : L In desly print S in coastal cliffs ... S. exposure. ... S. Laciduous woodland In fruit S S S ی S n, grassy slopes " S S 11 n' conferous woods. s s S In fruit s s acrub.

S

21	JUNE	, 1992	:	CALIFORNIA	
----	------	--------	---	------------	--

21 JUN	IE, 1992 : CALIFORNIA			
071	Calochortus westonii	Kenn Co., Walope Shirley Reak (off Rancheria Rod. S of alter Sierra)	2050 m	. In shade of conferous wo
072 073 074 075	Galochortus venustus Iris hartwegn	Kern Cr., E of Alta Sierra (around Alta Sierra Rd./155 junction)	1700 m.	Openings and barks in conif
22 JUNE	, 1992 : CALIFORNIA			
* 13076 077 078	Calochortus verustus Futillaria	[San Luis Ubispo Co., W of Paso Robles (on Adelaida Rd.)	550 m. ''	Open slopes & banks among
079 * 080 081 082	Calochertus albus rubellus	Som Luis Obiepor Co., W of Dempleton (York Mt. R.J.).	400 m.	Steep, story, shaded band
* 08 3 6 084	Calochortus obispoensis	[San Luis Ubiapo Co., NE of San] [Luis Obiapo : Reservoir Caryon]	150 m.	Creaties on loose serpentine clif
085	Calochortus clavatus	и 1	••	Steep story slopes above strea
米 08篇3	Keckiella cordifolia	41	• £	• • • • • • • • • • • • • • • • • • •
* 087	Paeonia californica	u	• •	
880	C. P. O star Ani P	•1	170-	du hanne alen anne alena
* 089 090	Calochottis simulars			In heavy clay among granzes or
* 091	Fritillaria biflora chocea var. Bloomeria/aurea		85	76
× 092				
093				
094				
095		(San Luio Obiapo Co., Santa)		· · · · ·
096	Silene lacinista	Jucia Ra., Cuesta Ridge Rol 4	700 m.	Open slopes on exposed se
097	Dendromecon rigidum	Lucia Ra., Cuesta Ridge Rol & off Cuesta Summit		
	キネコー おひ ご ご おう	•		

Dendromecon rigidum Keckiella cordifolia 097

098 099

odland. In fruit S ferous woodland White/pinks O long grosses. In fruit S Dehiseed O ks in deciduous An frint S. woodland. fs. In fruit s in in canyon bottom fellow O Scarlet S Few seeds. S DH

caused redge

Searlet S: few. Very compact Scarlet P.

23 JU	NE, 1992 : CALIFORNIA			
* 13100 101	Romneya coulteri	(Ventura Co., opp. Uzera Ranger) Station (on 33 S of Lockwood) Valley Rd. juncture)	1100 m.	Upen, level sites among sch
102 * 103 104	Calochortus splendens	Valley Rd. Junction) { Ventura Co., Sulphur Spring } { Canyon (off backwood Valley Rd.)	1280m	Upenings among Attenisia
105 * 106 * 107 108	Eenstemon centranthifoluis Eenstemon grinnellii scrophularioides	{ Ventura Co., Wagon Road Canyon} (Jochwood Valley Road)	1400 m.	Open stony banks & among
109 * 110 111 * 112	Calochortus tennedyi Calochortus splendens Bloomeria crocea var. Montana	r (11 miles Uzera junt) 1.	1450m.	Stony areas in openings am
113 * 114 115 116	Calochortus trannedyi Calochortus splendens.	Ventura Co., Jockwood Valley,	1540 _{m.}	Open meadours & among open
117 * 118 * 119 120	Calochortus plummerae Cheilanthes/Pellsea	(Loo Angeles Co., San Gebral Mts : head of Indian Caryon S off Soledad Caryon (off 14)	1350m. "	In chapavral on alopeo of
<u>24 Jun</u> * 13 121 122	E, 1992 : CALIFORNIA Penstemon grinellii	[Los Angeles Co., San Gabriel] [Mito., Big Ayunga Canyon.]	750m.	Upen, loose, stony elopes.
123 124 * 125 126 127	Calochortus palmeri Calochortus invenustus Allum Benstemon labtosus	(los Angeles Co., San Gabriel) Mts., Bandido Camp (off 2, W of Waterman Mountain)	1740m. 1, 1,	Among Astenisia with spane pin
128 128 129		• • .	:	

at in sandy clay. 1991 read from old capsules S in sandy elay. In fruit s scrub. In finit S long scrub Infrint S "S asse Artemisia. In fruit : mot montare Mot still in flower. decomposed granite Illac-pink S Dormant. S In fruit S ies on open slopes Pink/white S: few Pale lilae 5: few. More divinge-scatter 0 than Mt. Rivis population.

*		
13	3130	Renatemon spectabilis
	131	Renatemon spectabilis Minulus? brevipes
	132	•
	133	
*	134	Calochortus palmeri
•	135	•
	136	
	137	Calochortus palmeri
	138	
*	139	_ (Nerbensceae)
-	140	- (Merbensceae) - [Abronia villosa var. avita
	141	
	142	Calochortus concolor
	143	
	144	Swertia Calochortus concolor
*	145	Calochortus concolor
	146	
	147	
	148	Calochortus weedu
¥	149	Calochortus weedii Calochortus albus
	150	

13151	Calochortus ? splenders
152	· · · · ·
* 153	Calochortus dunnie Calochortus weedi
154	Calochortus weedin
155	• .
* 156	Yucca whipplei (whipplei) Agave
157	agove
158	-
159	Calochortus weedii

Riverside Co., San Jacinto	1600m.	Open slopes in decomposed of
Mts., SE of Banning : N of Rine Cove		Grante grit
Riverside Co., San Jounto Mts. Strawberry Valley (243 Adyllwild Rd. S of Idyelwild at Gubriltar West	1580m	Among grasses in open meadour
{ Riverside Co., San Jacinto Mts., [NW of Keen Camp Summit (74)	1450 m.	Open slopes
{ Riverside Co., Garner Valley, ? { SE of Keen Comp Summit }	1380m.	lepen 'flats' in sandy chay
ERwesside Co., San Jainto Mts. Mossis Ranch Rd:	1570m.	Among chapatral in grand
nr. Kenworthy Sta.	1400 m	Rocky, W-facing slopes; c
San Diego Co., ENE of dubian (nr. Whispering times on 78)	1280m.	Mia schist outerop on wor
[San Diegor Gr., Cuyamaca Mts.] [Weide of Jake Cuyamaca]	1410 m.	Upen story 'flats' overlaid in
[San Diego Co., Inspiration Point] [SE of Julian		
San Diego Co., ENE of Barmer (on 78)	850m.	Open sites among deser
[San Diego Co., W of Julian] to Santa Ysakel]	1280 to 910m.	Attequent on steep slopes &


In fruit S granite Bright yellow S: few. with few Pinis. Enk/white PS few Pinte PS: for Brightpink PS te grit Gellow. P among chaparral . O. White : read minature S: In fruit : few mature oded slopes. Jellow P In fruit S the volcanic debris of fruit S arrel in red clay of White totes. Jellow .S 0 et schub. In finit S Schiffs in chaparral Yellow O

26 JUN	NE, 1992 : CALIFORNIA			
* 13160 161 162	Calochortus weedii	{ San Diego Co., SE of Santa } yeabel	920 m.	Steep slope in granité girt ; o
** 13163 164	Hesperocallis undulata	San Bernardino Co., ESE of Barstour : off National Irails Havy near Hector Rd.	610m.	Low, desert hells : in sand on
27 JUNI	E, 1992 : NEVADA			
* 13165 166 167	Renstemon palmeri	[Clark Co., Kyle Canyon E of] Charlester Reak	1500m.	Open, stony slopes.
168	Calochertus mittalli	b i	2100 m.	Openings in light woodland ai
169		£,		
₩ 170	Jucca bacenta	1. b	1800 m.	lepen' flats' & slopes among &
171	Yucca bacesta Mirabilis	. Ij	11	
172				
173				
28 JUN	E, 1992 : CALIFORNIA	(4 C A. P. D. P. D.		
*	C. P. Dates Plannan	Enyo Co., Amargosa Ro., Daylight Pass between Groperne Mts. & Funeral Mts.	1315	Anna structure day and
13174	Calochortus flexuosus	Mr.	1315m. (43171)	Among stones along dry gull
175				
176	Colubration La martin and martin	(Aur C. Paramit Russe)	2130-	10- and and Artania
* 177	Calochostus trennedyi var. munji	i (Anyo Co., Paramint Range,)	ал то он, в	Gravelly where and there dry
* 178	Rensteman futuriformis Prostance Maridia austrino ii	{ Wildrose Comyon, WNW of } Charcoal Kilms		lipen areas among Artemisia . Gravelly ridges and along dry
* 179	Penstemon flotidus austinge i	I Churcow Inner	-	ана на селото на село На селото на
180	Peastemon palmeti			
181 182	Calesbutto Danie +	Show Co. Panamint Range alme	2300 m+	Elpeningo among Rinico in story a
	Calochortus panamintensis	Inyo Co., Panamint Range, above Charcoal Kilms to Felescope Reak	MOAA HI).	Read and Re
183		- many many to christope reason		

Seed minature S: feur among scrub.

verlaid with volcanic debris . Met need defusced S

on fruit 5



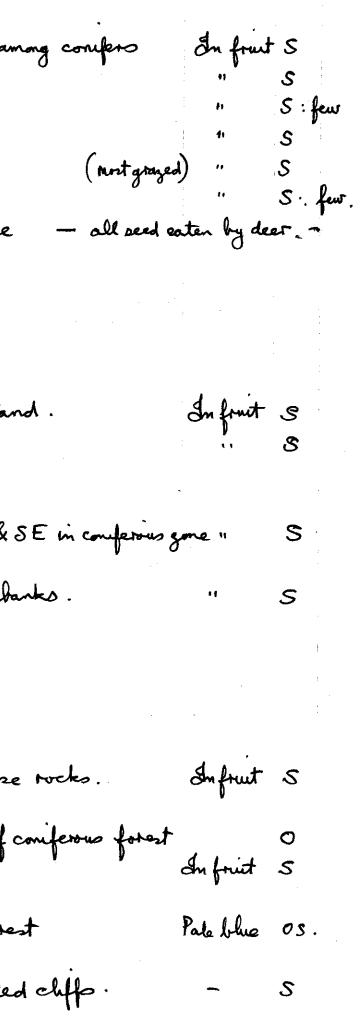
illeys, often through _ In fruit S secule.] in gravelly soil Infriit (most gone) S y'washes' among etones "S "S Pinke O soil with artenisia White P

*1	3184	Calochortus teennedyi	Somyo Co., Deep Springs Valley,	1620 m	Open, story slope with spar
*	185 186 187	Calochottus bruneaunis Briogonum ovalifoluim	SW of Gilbert Summit SW of Gilbert Summit Inyo Cr., White Mts., Westgard	22 3 0 m.	Upeningo among Astempia o
	188 189		Schyo Co., White Mts., SW of	2200 m.	Loose, story slope along mo
	190 19 2	Eenstemon floridus Renstemon scapoides	Schryo Co., White Mts., SW of Westgard Pass (on White Mr. Rd.).	13	Loose, stony slape along ma Steep stony slopes with occas
*	193 194	Argemone munita	Stryo Co., White Mts., above & below The Narrows (on 168)	2000 m.	Stony gravelly banks & distur
	195 196 197	Clenothera caespitosa asp. marguna Ostragalus coccineus	Stryo Co., White Mts., above & below The Narrows (on 168) ta Snyo Co., White Mts., Joll House Springs	1980 m.	Steep loose, clay slopes.

30 JUNE	E, 1992 : CALIFORNIA	-	
* 13198 199	Calochertus superbus	Seldorado Co., Shoo Ily Rd., N of Placementle (along Faumann Ridge Sf. of Spanish Ilat	720 m. Upenings among Pinis, of
200 201	Calochortus	(Ellorado Co., South Stork American River Canyon N of Clacerville	+400 m. Frequent on steep, shaded bank
3 JULY,	1992 : CALIFORNIA	Chle Mandering Con 8 at 11110127	
* 13202	Calochertus vestae	(Lake/Mendocino Co., E. of Willits? W of Lake Cillabury)	1250 m. Upen grassy slopes in hear
* 203	this macrosuphon	Jake Cr., NE of Jake Pillebory	1250 m. Upen grassy slopes in hear 1300 m. Upenings among Rimis in st 1630 m. Stony openings in conferen
* 204	Hackelia californica	(Trinity Co., Sassue Lookout Rd.)	1630 m. Stony openings in conferen
* 205	Calochortus	divove Zenia	
* 206	Etris tenuissima	li li	1660m. "
* 207	allium Roffmanie	8 ¥	5450'). Serpentine talus on open slop
80S ¥	Minulus aurantiscus	Arinity Co., W of Zenia	700 m. Steep tocky slopes and cliff b
2.09	Aris purdyi	Arinity Co., W of Zenia Hundoldt Co., NE of Alderpoint to Zenia	250m. Open story clopes at margins of
210	Calochortus	i v v v	** CI U)
211	Calochoptus vestae	Humboldt Gr., ENE of Garbenville to alderpoint	600 m. In cloy on open grassy slopes alo

se Artemisia, etc. In fruit (mont gone) S n level area. White / early read S: few In fruit S. argin of dry 'wach' In fruit 5 simal Juniparus "S bed roadside areas. In fruit s : plants almost destroyed ten in part shade shiftint S tes at margin of woods. Seed dehiered wy chay. In frint 5 tony chay ... S us woodland ... S ... S; "S "S;fwr pes in confetous woodland: s ledges. In fruit S. f conferous forest Seed dispersed ng ridge ; seed grazed by deci : bullies

4 JULY	, 1992 : CALIFORNIA			
*		{ Humbroldt Co., Striday Ridge, SSW of Willow Oreak (off Beng Summer!		
13212	Censtemon purpusu	(SSW of Willow Creek (off Kerry Summit	1580m.	Story areas in openings an
* 213	allium falcifolium		11,	
214	Calochortus coercileus	Lf .	t)	48
* 215	Atis tenussima	17	11	**
* 216	Erythronium californicum	88	in .	68
* 217	Phlox diffusa	11 .	••	44
218	Fritillaria glauca	\$ \$.	t • :	Loose talus on W. facing slope
219	Q		:	VO
220			-	
5 JULY	, 1992 : OREGON		• • •	
*				-
13221	Atio douglasiana Ario thompsonii	Curry Co., N of Brookings to Carpentarville (Carpenterville Frontage Rd.)	270 m .	Banks in mixed woodland
* 222	Sris thompsonii	Carpenterville (Carpenterville Frintage Kd.))1	**
223				
224				
* 225	Asis innominata	(Rogue River dramage)	400m.	Steep story slopes faring E& ?
226		(Rogue River dramage)	1	0 1 0
* 227	Atis immoninata	(Coos/Curry Co., vicinity of divide	650-700-	. Steep, stony slopes and ba
228		(Coos/Curry Co., vicinity of divide between hogue & Coquille drainages		, () .
229			:	
6 JULY	, 1992 : OREGON			
*		(Douglas (or., Calapooya Dunde) (nr. fare Co. luie) : ridge E of Huckleberry Mr. to Silica Mt.	1100	8 . 1 0
13230	Penstemon fruticosus	r(Mr. Jane (r. line): ridge t of	1120 m.	Exposed slopes, among loose
231		L Huckleberry Mr. To Silica Mt. J	17	
232	Arillum ? ovatum	U	ų .	Among scrub at margins of c
* 233	Frilluim ? ovatum Fris chrysophylla	k ∉	u	
234			· · ·	
235	Campanula		1150 m.	Openings in coniferous fore
236		P		
* 237	adianter pedatim	{Douglas (o., above Rock Creek } NW of Glide	320 m.	Un and at base of shades
238	•	INIW J CPJ	:	V V



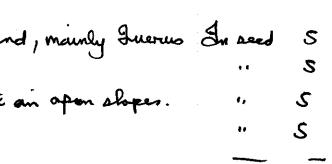
¥ 32 ₩ 2 ₩ 2		Susyrinchium douglasii Calochestrio coxii Comassia	[Douglas Co., W of Mystle Creek] (off Boomer Hill Rd.)	450 m Amory grasses & sparse confers on
* 2		Erythronium degonium	18	11
7/2	JULY	, 1992 : OREGON		
132	245 246	Chlox adoutgeno	S Douglas Cr., S of Filler (dunde (between Hatchett Creek & Cellahan Creek)	750m. Open tanks in coniferous
	.47		· · · ·	
* 2	248	Calochostus howellie	[Josephine Co., Eight Dollar Mt., SW of Selma	450-500 m [lpen, S-facing slopes, overla " (detritus; among sparse are
2	249	Fritillaria	(SW of Selma	" (detritus ; among sparse are
. 8	250	Stris Chrysophylla	18	11 P
	251 252 253 254 255	<u>SULY, 1992</u> <u>OREGON : 0</u> drie blacteata	CALIFORNIA (Oregon, Josephine Co:, along Rough) [& Ready Creek, NNE of OBmen)	450 m. Among scrub at margins of st
	256 257	Calochortus howellii	(Cone Mt. Rol. to Ulimer Rd.)	470 m. Among aptemisia on open story s
	258	Darlingtonia californica	(Some Mt. Rd. to Winner Rd.)	480 m. Wet areas where constant seeps
	259			
	260	Phlox adourgeno	{ Ur., Josephine Co., E of Jakelma Happy Camp Rd.	500-900 m. From shade in woodland to 850 m. Openings among confers.
-	261	Phlox adsurgeno Aris chrysophylla	(Happy Camp Rd.	850 m. Openings among confets.
	262			
	263	Calochortus persistens Fritillaria	[Cal., Siskiyou G., W of Yreka : [High Ridge Rd. NNW of Gunsight Rak	1750 m Open, story slope & among,
	264	Fritillaria	High Ridge Rd. NNW of Gunsight Rak	10
	265		li	
*	266	Calochortus persistens	1 1	1800 m. doose serpentine talus on op
	267	:		
	268			


steep serpentine slopes Infinit S s s S In fruit 5 forest rid with volcanic ? In seed S stostophylos, Pinnis etc) ... Sfew DH No seed ect. tream-bed. Seed dispersed (fur set). 0 slopes with volcanic debris : in flower : P rge occurs. In fruit S serpentine detritus In frint S Seed all definited en plope. In fruit.s

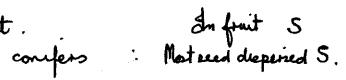
9 JULY 199	2 : CALIFORNIA					
		[Strinity Co., Scott Mountains,]	· · ·		:	
13269	Calochottus nudus	(Strinity Co., Scott Mountains,) (SW of Scott Mt. Summit on Harry 3.)	1590m.	Upen, wet meadour suttounded by confers.	Jeep laverd In fruit	les P
* 270	Dodecathern jeffreyi		34	4e U 1	In fruit	
271	010 0				•	
272						
273	Mirralus	[Sharta Co., S of Shingletown]	· · ·			
* 274	Fritillaria eastwoodiae	[Shasta Co., S of Shinglatown] (on Wilson Hill Rd.) }	1000 m.	Openings in mixed woodland, mainly Querus	o In seed	S
* 275	Stio tenussima	h	48		• •	S
* 276	Fremontoderdron californicum	••	850 m.	Among Arctostophylos, Emis, etc an open shopes.		S
* 277	Brodises elegans	Li I	۲.		÷+	S
278			:			
10 JULY, 1992	Eightonium purpurascens : CALIFORNIA					
13, 279	Aris hartwegn pinetorum	S Plumas Co., above Round Valley [1370 m.	Gravelly slopes among spasse confers.	In fruit Seed drop	S : fe
280	Eightronum purpurascens	{ Plumas Cr., above Round Valley] Reservoir, S of Greenville			Seed disp	iened -
281	0	V 22	;			
* 282	Lis hartwegn pinetorum	Elimas Co., N of Quincy	1070m.	Openingo in conferous forest. Margino of meadows among confers : 1	In fruit Most seed deep	S
* 283	Étris hartwegne pinetorum Calochortus rudus	Elunas Co., N of Quincy NNW	1100 m.	Margino of meadows among confers !!!	Most even diep	ened S
11 JULY, 19	92 : CALIFORNIA		ļ			•
			•			
* 13284	Minulus bilidus	Sierra Co., E of Downieville	1200 m.	Steep, gravelly, granite Alopes. Fissures in part-shaded granite outerop.	In frint.	S
285	Minulus bifidus Cheilanthes		- · · · ·	Fissures in part shaded granite outerop.	V -	LS
286						
287						
12 JULY, 1	992 : CALIFORNIA					
		· · ·	,			
#13288	Calochartus vestae	(Lake Co., Counter Valley, NE of]	290 m.	Among grasses in heavy clay of open, level este	In fruit	S.
289		Middletown				
* 290	Fremontodandron californicien	Lake Cr. above St. Helena Creek	490m	En mixed scrub on steep loose slope. Me	ntered dupe	ned S.
7. 2.0		{Lake Co., Coyste Valley, NE of } Middletown {Lake Co., above St. Helena Creek near Napa Co. line				
		Comments of the				
						s.,

by confers.

Jeeplaverdes P In fruit S







anite outerop. IS

of open, level eite Infinit S. loose slope. Motexed duperied S.